

#### KICK-OFF MEETING & WALKABOUT FEBRUARY 2, 2019





#### **COMMISSIONER DISTRICTS**



# AGENDA

#### 9:30 to 9:40 - Welcome

• Introductions

#### 9:40 to 10:20 - Presentation

- Purpose of Workshop
- Project Scope & Timeline
- Area Overview
- Split into Walkabout Groups

#### 10:20 to 11:30 - Walkabout

- Travel to starting point
- Walk Assessment
- Return

11:30 to 12:20 - Public Input

- Group Discussion
- Group Presentations

#### 12:20 to 12:30 – Wrap-Up

- Next Steps
- Questions




#### 1. PURPOSE OF WORKSHOP



### PURPOSE















ORLANDO SAFE STREETS INITIATIVE Curry Ford Road Safety Demonstration Project

SAFE STREETS ACADEMY DEMONSTRATION PROJECT Technical Memorandum | July 2018

### PURPOSE



VISION TASK FORCE VISION PLAN SUPPORT DOCUMENT



City of Orlando Parramore Comprehensive Neighborhood Plan Vision for a Healthy Community





ORANGE/MICHIGAN VISION PLAN

SUPPORT DOCUMENT - MAY 2010







VIRGINIA/LAKE HIGHLAND TRANSPORTATION & LAND USE STUDY

STRATEGIC PLAN

FINAL REPORT - FEBRUARY 21, 2017

### **CURRY FORD VISION STUDY AREA**



Cloverlawn Avenue

**Dixie Belle Drive** 



#### 2. PROJECT SCOPE & TIMELINE



The Curry Ford Vision Plan will address **residential character**, **business vitality**, **redevelopment opportunities** and **infrastructure** needs, and will culminate in a community-oriented vision for the future.



### **PROJECT SCOPE**

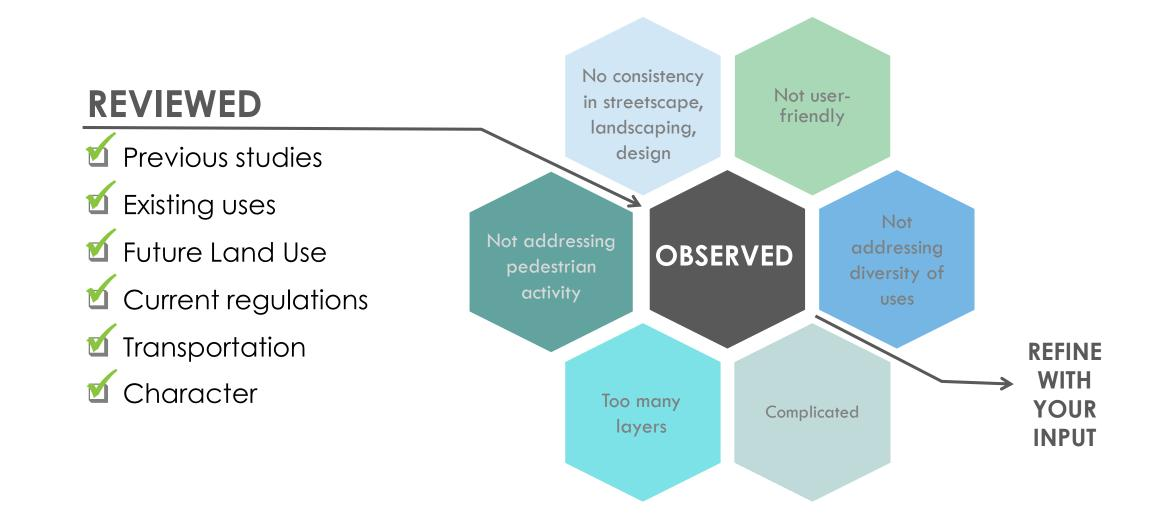
#### Evaluate:

- Existing and future land use
- Transportation
- Utilities
- Character
- Current regulations
- Growth potential

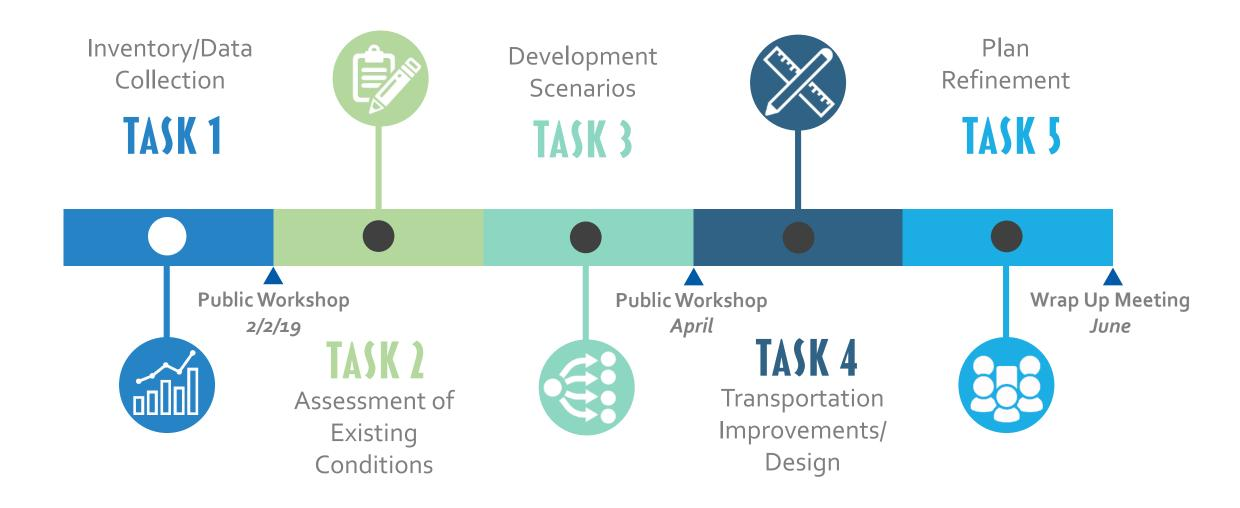
Provide guidance for accommodating future development in a manner that preserves and **enhances the quality of life** of its residents.



### **PROJECT SCOPE**



### **PROJECT TIMELINE**





#### **3. AREA OVERVIEW**



#### **AREA OVERVIEW**







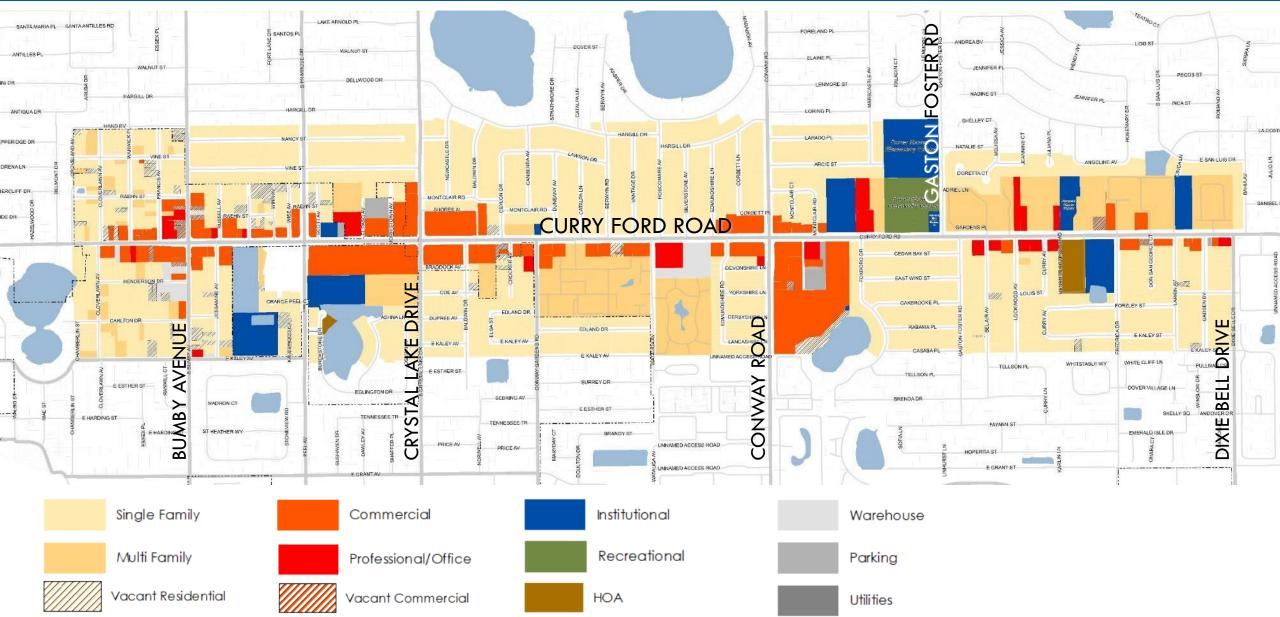
648 households (have members 65+)

13.7% on SNAP

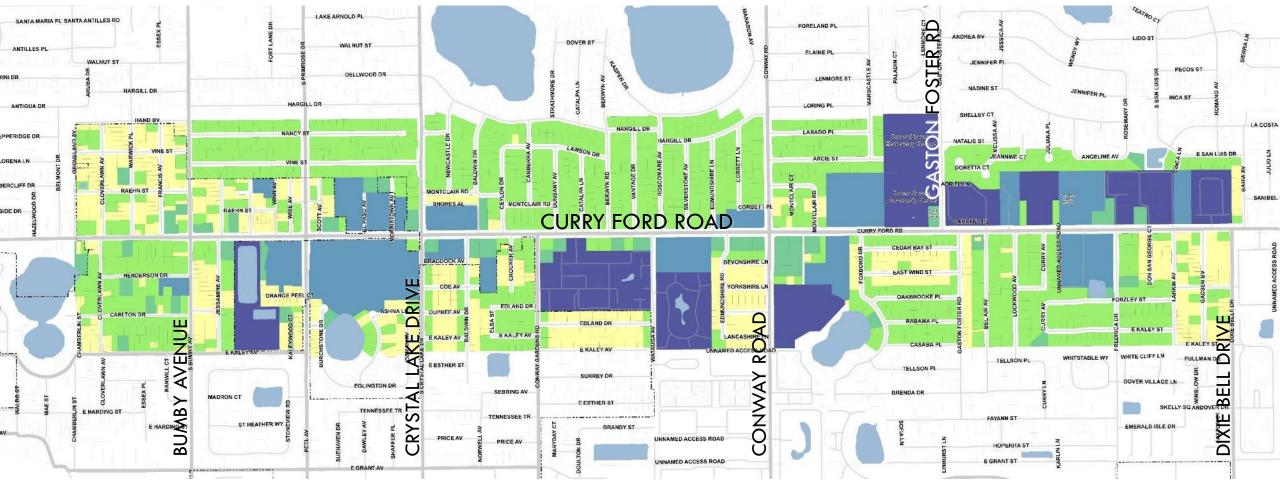


\$47,300 median household income

### **EXISTING LAND USE**



### **PARCEL SIZE**



#### Parcel Area



.....

< 0.20 acres (894 parcels)

0.21 - 0.50 acres (1082 parcels)

< 5 acres (11 parcels)

1.01 - 5.00 acres (166 parcels)

0.51 - 1.00 acres (47 parcels)

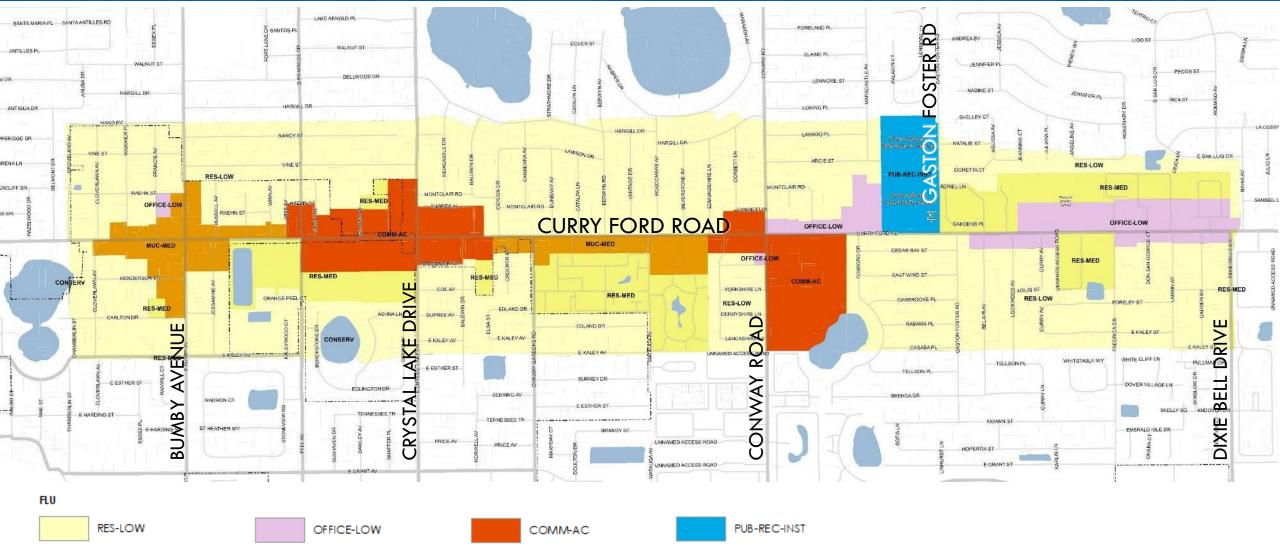
### **FUTURE LAND USE**

OFFICE-MED

MUC-MED

RES-MED

RES-MED/RES-PRO



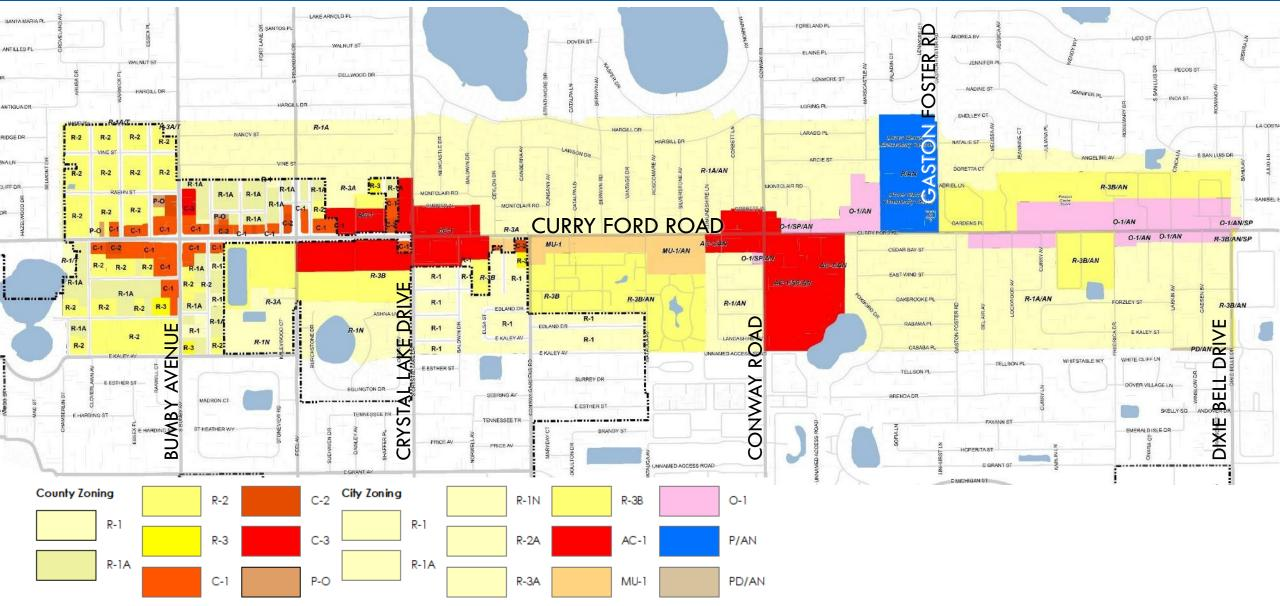


CONSERV

UR-A C/RES-PRO

UR-A C

#### ZONING



## **AREA OVERVIEW**

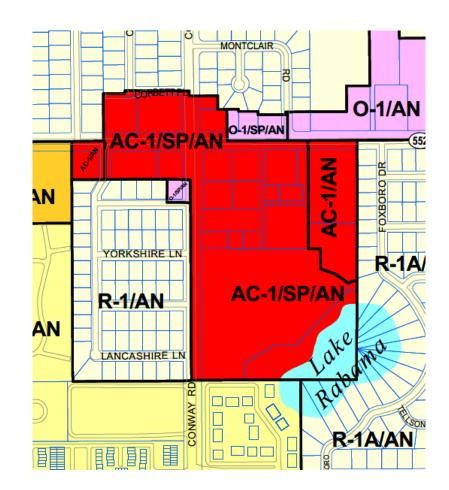
#### Sec. 62.498. - Conway Road Special Plan

*Purpose.* Protect the character of the Conway Road area, preserve the quality of life for area residents, and achieve regulatory consistency between the incorporated and unincorporated properties along Conway Road.

#### Prohibited Uses.

- 1. Temporary labor facilities;
- 2. Bail bond agencies;
- 3. Tattoo, body art or body piercing establishments;
- 4. Fortune telling, tarot card reading, palm reading and psychic services establishments;
- 5. Flea markets (except as operated in conjunction with a not-for-profit organization's fundraiser);
- 6. Bottle clubs;
- 7. Car-title loan facilities; and
- 8. Check cashing facilities

*Prohibits* pole signs, and chain link fences in front yard.



#### **EXISTING BUILDINGS & ZONING**

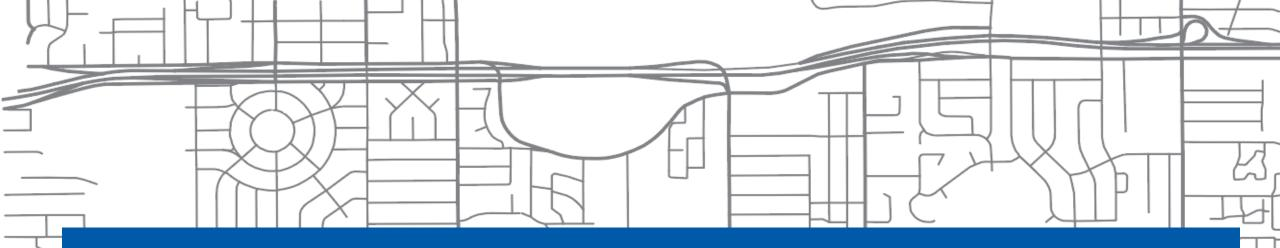








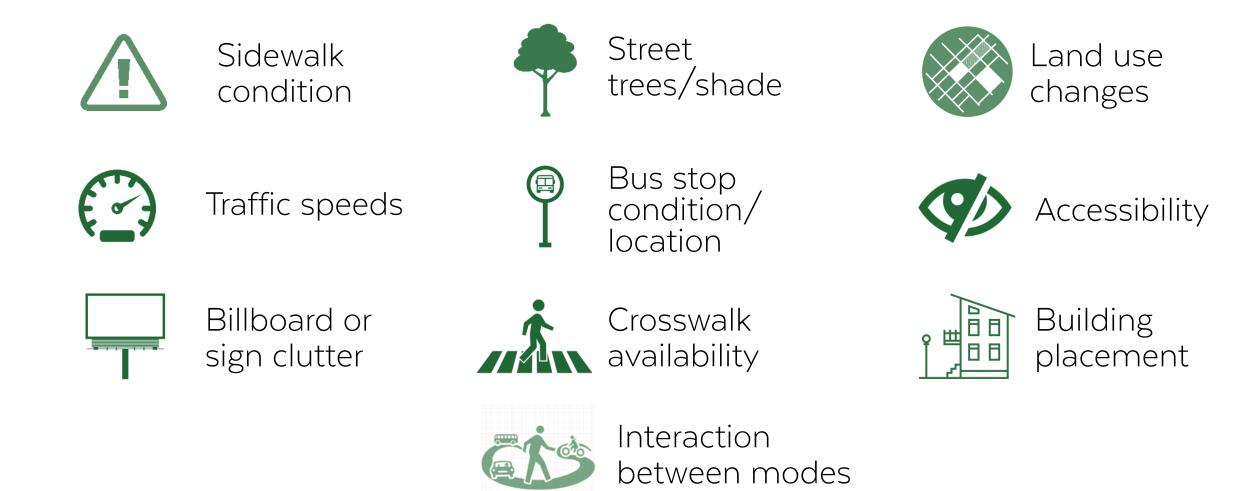




#### **4. WALKABOUT**



## WHAT TO OBSERVE



### WALKABOUT ROUTES



#### 0.55 miles

Meet east of Checks Cashed building in Dover Shores Shopping Center



0.6 miles **2** 

Meet east of Subway building in Conway Plaza Shopping Center



0.9 miles

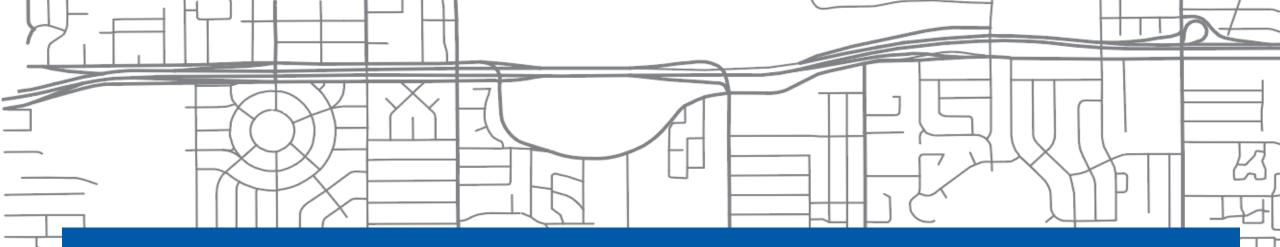
Leave from Dover Shores Community Center



### WALKABOUT SAFETY TIPS

- Wear a safety vest
- Stay behind the walk leader, let leader set the pace
- Stay on sidewalks whenever possible
- Obey traffic signals
- Notify the leader if you want to leave the walkabout

# Be back no later than 11:30 See you soon, have fun



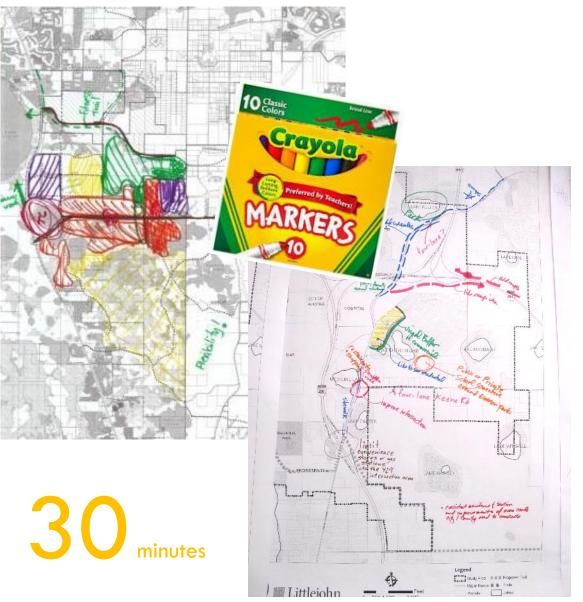
#### **5. GROUP DISCUSSION**



## **GROUP DISCUSSION**

- Base map
- □ Table facilitator
- Markers to draw or write comments
- Representative from each table will present comments to the group
- Comment Forms





#### **GROUP DISCUSSION**





#### **6. NEXT STEPS**



## **NEXT STEPS**

- Come out to our next meeting in April (date TBD)
- Take our online survey in English or Spanish
- Take a card to share with your neighbors
- Take a comment form



#### surveymonkey.com/r/CurryFord

surveymonkey.com/r/CurryFordSV