

APPENDIX I WALK ABOUT AND WORKSHOP NOTES



Community Meeting #1: Kick-Off and Walkabout

Meeting Minutes

Saturday, February 2, 2019 9:30AM - 12:30PM Dover Shores Community Center 1400 Gaston Foster Rd, Orlando, FL

Meeting Attendees

- District 2 City Commissioner Tony Ortiz
- District 4 City Commissioner Patty Sheehan
- Orange County Commissioner Mayra Uribe
- City and County Staff
- Consultants from S&ME, Toole Design Group, and Wyche& Associates
- Members of the public

Overview

The first Curry Ford Vision Plan community meeting took place on Saturday February 2, 2019 at the Dover Shores Community Center from 9:30AM until 12:30PM. A total of 50 people signed in, not including commissioners and staff. The breakdown of the Kick-Off and Walkabout were as follows:

9:30 AM to 10:10 AM: Participants were greeted by Jason Burton. Commissioners Sheehan and Uribe also welcomed the participants. S&ME presented a PowerPoint introducing the Curry Ford Vision Plan project scope and schedule, and briefly covered background, City expectations, and future opportunities for public input. Walkabout instructions and safety recommendations were given by S&ME staff.

10:10 AM to 10:20AM: Participants were given the opportunity to choose the route they wished to walk. The participants split into groups and picked up their safety vests. Each route group included a leader/guide and a person in charge of taking notes.

10:20AM to 10:30AM: Traveled by foot or car to the route starting points. The City shuttled participants in the further routes to their starting points.

10:30AM to 11:30AM: Walkabouts took place and participants returned to the Community Center for the map activity portion of the meeting.

11:30 AM to 12:30 PM: Participants sat at one of six tables and with the help of a facilitator discussed their observations of the corridor and their desired improvements. One participant from each table presented their observations of corridor's limitations and potential improvements to the entire group. S&ME took notes on large notepads for all to see. Participants were given the opportunity to ask questions, none were posed.

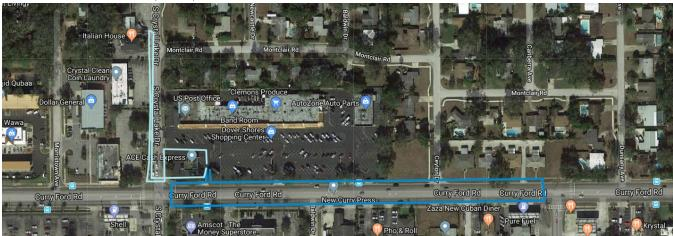


Walkabout Session Notes

ROUTE 1

Route Leaders: Pat Tyjeski, Chris Dougherty, Stephanie Shealey

Commissioner Sheehan participated in this route.



- Dead landscaping need more consistent landscaping design
- Corporate design (AutoZone, Amscot, etc.) lacks neighborhood feel
- Some participants noted inconsistent signage between businesses in the Conway Shopping Center and wished to see a consistent theme without being so strict that all the signs would look the same.
 - o Some participants wanted to see pole signs prohibited
- Noted how crowded the sidewalk is at the intersection of Curry Ford and Crystal Lake (SE corner).

The poles and utility boxes do not leave enough room for wheelchairs to maneuver safely.

- Wider sidewalk (7'+) is more comfortable
- Lighting is insufficient at night and most are not LED
- Remove billboards
- Grade change for driveway aprons is too steep
- Redevelop vacant lots: East-end market, live-work units, park space for festivals, artist work space, gazebo, A la Cart-style food truck park
- Development should provide more "eyes on the street"
- Develop County stormwater facility into park space
- Traffic noise is loud
- Noticed new businesses when they were stuck waiting in traffic from the Road Diet
- Not all residents want sidewalks on their neighborhood streets



Figure 1. Billboard



- Duplex development looks nice
- When the line between on-site parking and the public sidewalk is not delineated, cars tend to encroach into the sidewalk blocking passage.
- Would like community space for library, media center, or board games
- Vacant lots are littered with trash
- Consider using block walls between commercial and single-family sites.
- Put together a façade grant program
- Restrict uses:
 - o No check cashing
 - o No used car lots
- Make sure all bus stops have amenities (bench and cover)
- Reduce speeds on Curry Ford
- Need to make city staff aware of proper placement of tactile warning strips at intersections
- Only saw one trash receptacle in the entire route.
- Talked about how most sites are not very deep. If they redevelop, there will not be enough room to put parking in the rear. It will need to be to the side of the building.
- Noted drainage grills on pedestrian paths. Dangerous for pets.



Figure 2. Duplexes



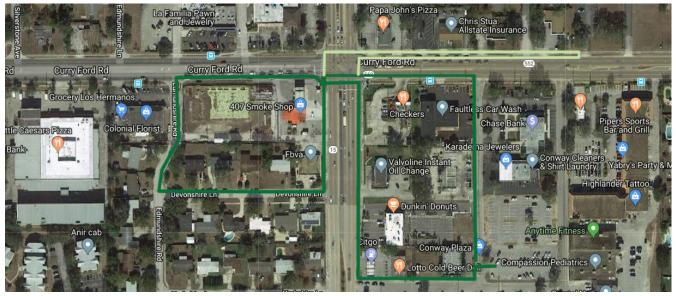
Figure 3. Tactile Warning





ROUTE 2

Route Leaders: Adeline Collot and Ian Lockwood



- Sight triangle; utility box placement and landscaping make it hard to see what traffic is coming at the Conway & Curry Ford Intersection
- There is a lack of sidewalk connections within commercial plaza
- Uneven sidewalk; overall not very wheelchair friendly
- Sod is not on the same level as sidewalk; tripping hazard
- Lack of pedestrian level lighting at intersections and sidewalk
- Motorist components (i.e. traffic light control boxes) reduce width of pedestrian zone
- Lack of space for pedestrian landing at intersections
- Turning radius at some residential streets seems too large
- Lack of left-turn lane coming out of Walgreens and a lot of businesses in the area
- Lack of lighting at dumpster (Walgreens); creates ambush point; make use of security/defensive landscaping
- ADA detectable warning strip
 - o Placement and layout
 - o Lack of maintenance
 - o Not up to code
- Lack of screening at street drains/inlets
- Lack of shade along sidewalk
- Inconsistent sidewalk width and layout
- Bus shelters; lack of shade/ trash receptacles



Figure 5. Uneven Surfaces



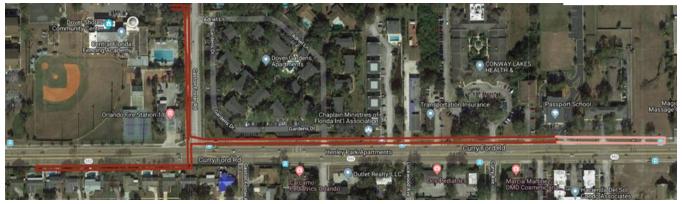
- Missing bike lanes; saw a biker crossing Curry Ford midblock and almost got hit
- Biker-pedestrian conflict; sharing same sidewalk
- Owner-City responsibility to maintain sidewalks?
- Kids walking to school- is it safe?



ROUTE 3

Route Leader: Jay Hood

Commissioner Ortiz participated in this route.



- Narrow sidewalks
- Bike connection to the school/community center is lacking
- Park entrance is hidden
- Need better/consistent wayfinding across the district
- Need more buffer between sidewalks and road
- Improve tree cover
- Look into signal timing for pedestrian crossing of Curry Ford at Gaston Foster (long delay)
- Guard railing and tall wall create a claustrophobic environment
- Need to pick up litter
- Crosswalks & curbs are worn, not ADA compliant
- Not all bus stops have shelters/amenities or sidewalks that lead to the curb
- Passport school needs a mid-block crossing so kids can safely traverse
- The City & FDOT are discussing how to reduce speeds on Curry Ford and adding a light at Frederica
- There are large parcels with high redevelopment potential, need to think about uses we want to see
- Add recycle bins along Curry Ford
- Need more public open space



Figure 6. Bus Stop



Breakout Session Notes

- Walking environment needs to be more fluid, fewer obstacles in sidewalk and extending sidewalks west of Bumby along Curry Ford
- Create design guidelines for facades and signage (no billboards)
- Create a design overlay to keep the area unique but make it more consistent (i.e. setbacks)
- Shortage of public greenspace, create parklets
- Improve landscaping along streets and in medians (no crepe myrtles) and keep it consistent
- Coordinate with Market Street to reach out to businesses about making improvements
- Improve bike environment (i.e. shared use trail)
- Develop mid-block crossings to improve connectivity and accessibility
- Implement traffic calming strategies along Curry Ford and in the neighborhoods with cut-through traffic
- Develop a neighborhood identity/brand through wayfinding, and placemaking
- Expand the Conway Special Plan restrictions along Curry Ford
- Expand the mix of uses to keep the area lively past 5PM
- Improve lighting (shielded lighting)
- Create transitions between residential and commercial
- Redesign Curry Ford
- Develop more community uses (library, parks, etc.)
- Explore opportunities for public uses in the County stormwater ponds
- Install new tactile warning strips at intersections to meet ADA requirements
- Determine undesirable uses (i.e. used car dealerships)
- Evaluate existing bus routes and stop locations for ease of access



Workshop Photos & Sign In Sheets















Community Meeting #1: Kick-Off and Walkabout Meeting Minutes February 2, 2019

CURRY FORD VISION PLAN















Community Meeting #2

Meeting Minutes

Tuesday, April 16, 2019 6:00 PM – 8:00 PM Dover Shores Community Center 1400 Gaston Foster Rd, Orlando, FL

Meeting Attendees

- District 4 City Commissioner Patty Sheehan
- City Staff
- Consultants from S&ME, Inc., Toole Design Group, and Wyche & Associates
- Members of the public

Overview

The second Curry Ford Vision Plan community meeting took place on Tuesday, April 16, 2019 at the Dover Shores Community Center from 6:00 PM to 8:00 PM. A total of 72 people attended, not including commissioners and staff.

Elisabeth Dang, City Planning Division Chief Planner, welcomed the participants and introduced City staff and Pat Tyjeski, S&ME Project Manager. The Consulting Team went through a PowerPoint presentation addressing the following topics:

- 1. Purpose of Workshop #2
- 2. Project Scope & Timeline
- 3. Workshop #1 Observations
- 4. Area Overview
- 5. Redevelopment Potential
- 6. Roadway Design
- 7. Public Input/Stations
- 8. Next Steps

During the presentation, Ms. Tyjeski mentioned the Curry Ford West Main Street and invited Ms. Debra Ray to introduce herself and speak briefly about the program. Also, prior to the Public Input session, Ms. Tyjeski asked Commissioner Sheehan if she wanted to address the workshop attendees and she did. The presentation concluded at 7 PM.

After the presentation, workshop attendees were invited to visit four stations that were set up around the room for obtaining more detailed information regarding the topics discussed during the presentation. The stations were as follows:

- 1. Land use, zoning and development scenarios
- 2. Urban form, architecture and signs
- 3. Roadway cross sections
- 4. Online survey results and workshop #1 comments

Two S&ME/City staff members facilitated each station and answered questions from the public. After the attendees visited the stations and provided comments, they were invited to place green colored dots on any comments, graphics or maps that they liked the most, and red dots for items they liked the least. There were also markers and large notepads at each station for the public to provide comments. The public input session ended at 8 PM.

Public Comments

The following comments were collected from notes placed on the large note pads and display boards:

- More trees
- Like shade trees
- Use palm trees rather than oaks much less maintenance
- Palm trees provide no shade
- More crosswalks
- Like mid-block crossings
- Need flash lights at mid-block crossings
- Mid-block crossings are dangerous
- Need bike paths
- Multi-use path on North Bumby has helped greatly
- Like separated bike lanes
- Better sidewalks
- Need sitting areas along sidewalks
- Plants next to the building help the vertical height
- ADA Sidewalks not conducive to wheelchairs
- ADA (accessibility) is top priority as we have an aging population and need to have equal enjoyment
- Keep accessibility (ADA) at top of mind in implemented changes. Increase awareness of people with disabilities.
- Improve walkability with bike paths and sidewalks
- Improve bus stops
- Off-peak parallel parking won't fly especially further east close to Semoran
- No parallel parking (2)
- Parking and bikes out of roadway
- No parallel parking on Crystal Lake Drive
- Concerned with on-street/parallel parking
- Ensure parked cars along Curry Ford do not block view of oncoming traffic
- Install speed bumps in the neighborhood
- Talked about not reducing lanes on Curry Ford, but essentially they are at some time of day
- Curry Ford between Bumby and Primrose needs to be narrow or have traffic calming based on area character
- Get Orange County buy-in/participation
- Need connection to Demetree Park
- Connect greenwood Cemetery to the pedestrian/bike system. Let it function like a park
- Don't like new Walgreens building right up to the sidewalk, dangerous for cars, people and bikes
- Crime & safety do change when Vision Plans are implemented.
- More lighting
- More/better lighting same color temperature/brighter
- Move power lines no 2-stories or urban development where power lines are so obvious

- Landscaping should not block view of oncoming traffic
- Keep small town atmosphere (e.g. Plant Street in Winter Garden), don't encourage over development
- Do not over develop no 3-stories on Henderson Drive
- Develop as much as possible. We are missing a "Park Avenue" and "Mills" vibe and area. Would attract a lot of people in the community
- Multi-dwelling/mixed-use/accessible living will help the area as we continue to build community and inclusivity (+ aging)
- Liked Publix/Papa John's rendering slide showing potential development
- Single use buildings are better, but not fast food chains
- Like the low rise buildings with balconies
- Improve appearance surrounding apartment complex behind Bruno's pizza
- Limit uses no car dealerships

Images with largest amount of green dots (favorite)




















Images with largest amount of red dots (least favorite)















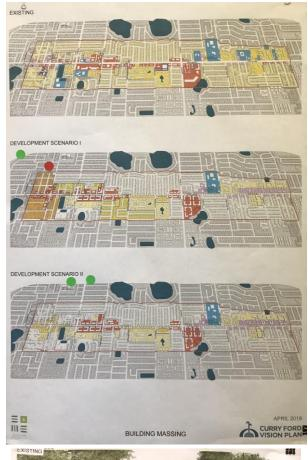


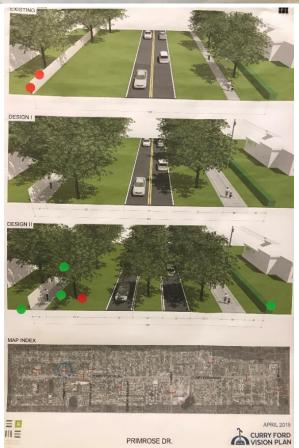


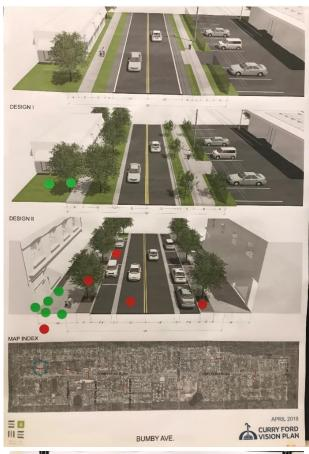
Workshop Photos

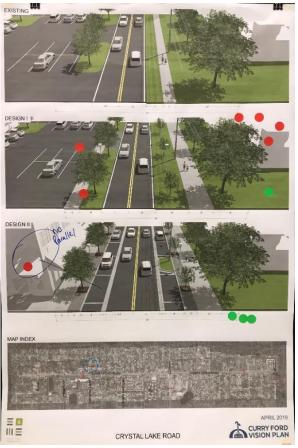

















DIXIE BELLE DR.

≡**□** ||| = APRIL 2019
CURRY FORD
VISION PLAN







Community Meeting #3

Meeting Minutes

Tuesday, July 2, 2019 6:00 PM – 7:30 PM Dover Shores Community Center 1400 Gaston Foster Rd, Orlando, FL

Meeting Attendees

- District 2 City Commissioner Tony Ortiz
- District 4 City Commissioner Patty Sheehan
- City Staff
- Consultants from S&ME, Inc. and Wyche & Associates
- Members of the public

Overview

The third Curry Ford Vision Plan community meeting took place on Tuesday, July 2, 2019 at the Dover Shores Community Center from 6:00 PM to 7:30 PM. A total of 50 people attended, not including staff.

Elisabeth Dang, City Planning Division Manager, welcomed the participants and introduced City staff and the Consulting Team. Pat Tyjeski, S&ME Project Manager, went through a PowerPoint presentation addressing the following topics:

- 1. Purpose of Workshop #3
- 2. Project Scope & Timeline
- 3. Workshop Observations
- 4. Background Report
- 5. Vision Plan/Recommendations
- 6. Target Redevelopment Opportunities
- 8. Next Steps
- 7. Questions and Comments

Prior to starting the presentation, Ms. Tyjeski introduced Ms. Debra Ray, Curry Ford West Executive Director, who gave an overview of the program and recent achievements and activities. During the presentation, Ms. Tyjeski mentioned that the Vision Plan document will be made available online on July 8, and the public would have until July 22, 2019 to submit comments and questions to staff via mail or email. After the presentation, workshop attendees were invited to go to a member of staff/consulting team to ask questions or express comments about the Vision Plan. Comment sheets and information cards were also made available to all the attendees.

The workshop ended at 7:30 PM.

Workshop Photos











